Second Administrative Level Boundaries (SALB)



Geospatial Information Section & Statistics Division



- Goals
- Global agenda
- How does SALB work?
- Latest News



Goals

The Second Administrative Level Boundaries (SALB) initiative aims at compiling data on administrative boundaries and names from authoritative source such as the official National Geospatial Information Authorities.

In this context SALB objectives are:

- i. compile authoritative GIS dataset worldwide for administrative boundaries and names for level 1 and 2, at 1million scale; and
- ii. identify and maintain point of contacts of the National Geospatial Authorities on administrative boundaries and names.
- iii. maintain an overview of historical changes of national administrative units;





Provision of reliable geospatial information for risk and disasters



... "Providing reliable geospatial information in support of comprehensive hazard and risk assessment and knowledge and information sharing



Integration of statistics and geospatial data while ensuring national ownership



... "increasing the availability of high quality, timely and reliable data disaggregated by [...] geographic location"

... "promoting geospatial information while ensuring national ownership"

... "promoting a framework for disaggregated data to link between statistics and geographic location"



Administrative boundaries are a priority core fundamental data theme




United Nations Committee of Expert on Global Geospatial Management *Item 5 - Determination of global fundamental geospatial data themes*

... "highlighted administrative boundaries as a priority "core global fundamental geospatial data theme"

... "noted the importance of the availability of seamless global administrative level boundary data for countries, and to continue to contribute to the SALB project"



Promoting internationally the use of local names



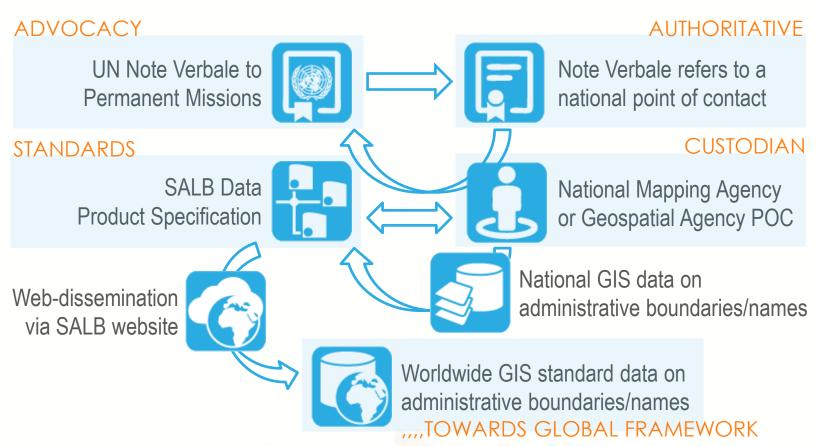
- promoting the recording of locally-used names reflecting the languages and traditions of a country for administrative names
- promoting the use of these names internationally and use of a single scientifically-based romanization system for administrative names







How does SALB work ?





Latest news



Data Product Standard



Data holdings review & integration

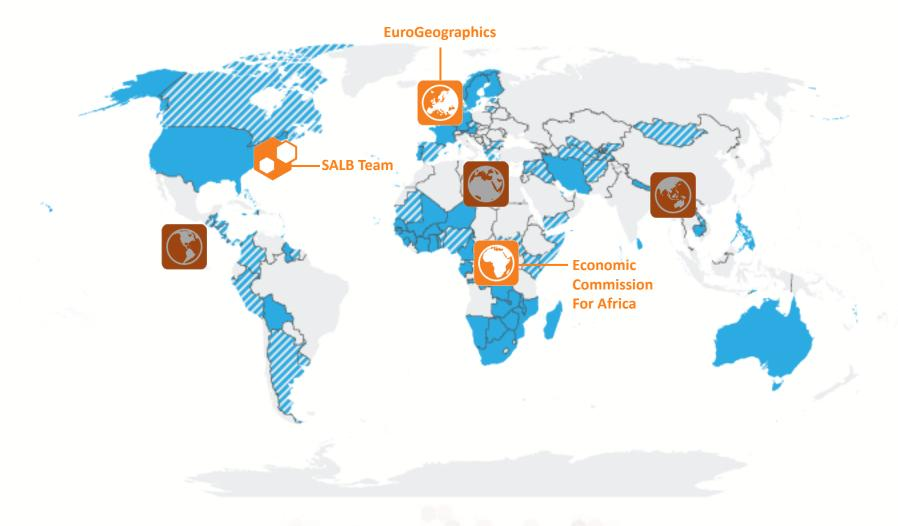


Web-platform, to be salb.un.org



Participation of EuroGeographics to the initiative







Guillaume Le Sourd

SALB Project Manager Geospatial Information Section United Nations salb@un.org +1-917-367-9534